

UNIVERSITY
LANDS


FIELD
NOTES


G.L.O.

81728

5.0.1

NATIONWIDE
SERIES






8728

T
L
V
O
R
S
T
U
V
W
X
Y
Z

University Lands
FIELD NOTES

(78)

A
B
C
D
E
F
G
H
I
J
K
L
M
N
O
P
Q
R
S
T
U
V
W
X
Y
Z



The number of Blocks has
been changed this 7th of April
1880.

Plot and field notes of University Lands
League No. 8.
Cooke County Texas.

The foregoing Plot shows the U. L. No. 8 as subdivided
December 1877. The single dotted line near the southern
extremity is the line run by Ragdale the former
C.S. which line is 1000^{rs} North of the line I run.
The double dotted line below the Southern extremity
is the line run by Pury when he sectionized the lands
the line is 140^{rs} South of the line I run. Old
line & old bearings cant be found

W. Hulen C.S.C. Texas

Survey No. 2 Section No. 1.

The State of Texas } Plot and field notes of a survey of
County of Cooke } 255 acres of land made by virtue
of an Act entitled an Act for the subdivision and sale
of the University Land. Passed 1874 and an Act Passed
1876. Said survey is middle quarter of Section No. 1
Situated in Cooke County Texas on the waters of Red
River about 10 miles NE of Gainesville. Beginning
at the SW corner of survey No. 1 Section No. 1. Thence
West 1040^{rs} pile stone in small prairie Thence

North 1385 was the N Blinc of W L N^o 8 pile stone
Thence East with said line 1040 was the NW cor
of sur N^o 1 Sec N^o 1 pile stone. Thence South with
said line 1385 was with said line to place of begin
ning. Surveyed December 11th 1877

Thos Murrell $\frac{3}{4}$ C
Variation $7\frac{1}{2}$ East - John Vincent $\frac{3}{4}$ M
I H Hulen C S of C C Texas do hereby
certify that the foregoing Plot and field notes were
made according to law and that the limits bound
aries and corners together with marks natural
and artificial are therein truly described.

H Hulen C S C C Tex.

Survey N^o 1 Section N^o 1.

The State of Texas $\frac{3}{4}$ Plot and field notes of a survey
County of Cooke $\frac{3}{4}$ of 255 acre of land made by
virtue of an act entitled an act for the subdivision
and sale of the University Lands, Passed 1874
and an Act Passed 1876. Said Survey is East
quarter of Section N^o 1. Situated In Cooke
County Texas on the waters of Red River
about 10 miles N E of Gainesville. Beginning
at the N E cor of W L N^o 8 and at NW cor of
the Fannin County S L a P.O. fr. a Red Oak mk
F. C. S. L. brs N 61 W 12 was Thence South 1385 was sta
in bed of branch an Elm mk + N 36 E 8 was
a C.M. mk + brs S 61 W 2 $\frac{1}{2}$ was. Thence West 1040
was pile stone a P O mk + brs S 60 E 2 was do mk
H brs N 36 W 6 was. Thence North 1385 was the
N B line of league 8 pile stone Thence East
1040 was with said line to the place of begin
ning

Thos Murrell $\frac{3}{4}$ C
Surveyed Dec 11th 1877 - John Vincent $\frac{3}{4}$ M
Variation $7\frac{1}{2}$ East
I H Hulen C S of C C Texas do

herby certify that the foregoing Plat and field notes were made according to law and that the limits boundaries and corners together with marks natural and artificial are therein truly described

J. H. Kulin S. S. of S. C. Texas

Survey No 3 Section No 1

The State of Texas } Plat and field notes of a survey
County of Cooke } of 205 acres of Land made by virtue
of an act entitled an act for the subdivision and sale of
the University Land, Passed 1874 and an act Passed
1876. Said survey is West quarter of section No 1.

Situated in Cooke County Texas on the waters of
Red River about 10 miles NE of Gainesville. Beginning
at a pile stone in prairie the SW cor of sur No 2 Sec
No 1. Thence West 836 ras the SE cor of a 320 acres sur
for C. H. Ham. Thence North with E Bline of same 1385
ras his NE cor. Thence East with the N Bline of WL
No 8 836 ras the NW cor of sur No 2 Sec No 1 Thence
South with E N Bline of same 1385 ras to place
of beginning. Surveyed Dec 14th 1877.

Thos Murrell S. C.

Variation $7\frac{1}{2}^{\circ}$ E -

James Henderson S. W.

J. H. Kulin S. S. of S. C. Texas do herby certify
that the foregoing Plat and field notes were made according
to law and that the limits boundaries and corners
together with marks natural ~~natural~~ and
artificial are therein truly described

J. H. Kulin S. S. of S. C. Texas

Survey No 1 Section No 2.

The State of Texas } Plat and field notes of a survey
County of Cooke } of 160 acres of land made by
virtue of an act entitled an act for the subdivision
and sale of the University Land, Passed 1874 and
an act Passed 1876. Said survey is NE quarter of
section No 2. Situated in Cooke County Texas on

the waters of Red River about 10 miles NE of
Gainesville. Beginning at the SE corner of sur No 1
Sec No 1 stake in bed of branch an Elm mk x br
N 36° E 8 ras a CM brs mk x br S 61° N 2 1/2 ras Thence
South 230 ras cut 280 ras same 336 ras same 380
ras same 870 ras pile stone in small hollow a
S.O. mk x br N 15° E 5 ras a P.O. mk x br N 43° E
8 ras Thence West 5 ras branch 835 ras branch
850 ras branch ^{10410 ras} 10410 pile stone (one mk x) Thence
North 870 ras SW cor of sur No 1 Sec No 1 Thence
East with S Blinc of same 10410 ras to the place
of beginning. Surveyed December 14 1877.
Variation 1/2 East. Thos Murrell S. C.
Linas mk = James Vincent J. W.

I H Kuler C S of C. C. Texas do hereby
certify that the foregoing Plot and field notes were
made according to law and that the limits bound-
aries and courses together with marks natural
and artificial are therein truly described

H Kuler C S of C. C. Texas
Survey No 2, Section No 2
The State of Texas } Plot and field notes of a
County of Cooke } survey of 160 of land made
by virtue of an act for the subdivision and
sale of the University Land. Passed 1874 and
an act Passed 1876. Said survey is NW quarter
of section No 2 situated in Cooke County Texas
on the waters of Red River about 10 miles
NE of Gainesville. Beginning at the SW cor
of sur No 1 Sec 2 20 ras East of a rocky ravine
large pile stone one mk x Thence West 20 ras
rocky ravine 10410 ras pile stone in prairie for
a P.O. mk x br S 46° N 13 ras do, mk x br S 30° E
9 ras. Thence North 870 ras pile stone in small
prairie the SW cor of sur No 2 Sec No 1.

Thence East 1040 ras the NW cor Sur No 1 Sec No 2.
Thence South 870 ras the SW cor of same to the begin-
ning. Surveyed December 14th 1877. Variation 7 $\frac{1}{2}$ ^o
East.

Thos Murrell $\frac{3}{4}$ C
marked with \equiv James Vincent $\frac{3}{4}$ M.

I H Hulen C S of Co Texas do hereby
certify that the foregoing Plat and field notes were
made according to law and that the limits boundaries
and corners together with marks natural and arti-
ficial are therein truly described.

H Hulen C S Co Tex.

Survey No 3 Section No 2.

The State of Texas $\frac{3}{4}$ Plat and field notes of a survey
County of Cooke $\frac{7}{8}$ of 160 acres of land made by virtue
of an act entitled an act for the subdivision and sale
of the University Land, Passed 1874 and an act
Passed 1876 said survey is SW quarter of section No
2. Situated in Cooke County Texas on the western
of Red River about 10 miles NE of Gainesville.
Beginning at the SW at the SW cor of Sur No 2. ~~Side~~
~~No 2~~ pile stone in prairie for a P.O. mk x x brs S46 N 13 ras
x mk x x brs S30 E 9 ras - South 870 ras pile stone in
prairie for an Elm mk x x brs S63 E 18 ras a double Elm
mk x x brs S44 E 17 ras. Thence East 210 ras branch
345 ras branch 470 ras branch 500 ras branch 1040 ras
pile stone for a P.O. mk x x brs N20 E 2 ras a 870 E
4 ras Thence North with NB line of Sur No 4 Sec 2
870 ras its NW cor pile stone near rocky ravine
Thence West 20 ras rocky ravine 1040 ras to place
of beginning. Surveyed Dec 14th 1877.

Thos Murrell $\frac{3}{4}$ C
Variation 7 $\frac{1}{2}$ East - James Vincent $\frac{3}{4}$ M.

I H Hulen C S of Co Texas do hereby
certify that the foregoing Plat and field notes were
made according to law and that the limits bound-

corners and courses together with marks natural and artificial are therein truly described.

H. Hulen C. S. & C. Tex.
Survey No 4 Section No 2.

The State of Texas $\frac{3}{4}$ Plat and field notes of a County of Coake $\frac{3}{4}$ survey of 160 acres of land made by virtue of an Act entitled an Act for the subdivision and sale of the University Land" Passed 1874 and an Act Passed 1876. Said survey is S E quarter of Section No 2. Situated in Coake County Texas on the waters of Red River about 10 miles NE of Gainesville.

Beginning at the NE cor of Sur No 3 Sec No 2 a pile stone ^{one} m k x near a rocky ravine. Thence South with E B line of same 870 ras its SE cor a pile stone f w. a P. O. m k x x brs N 20° E 2 ras da S 71° E 4 ras Thence East 200 ras old cor 1040 pile stone f w a P. O. m k x x brs N 30° E 7 ras da m k x brs S 30° N 10 ras. Thence North 870 ras SE cor sur No 1 Sec No 2 pile stone in small hollow a S. O. m k x x brs N 15° E 5 ras a P. O. m k x brs N 45° E 8 ras Thence West with S B line said sur 1040 ras beginning. Survey Dec 14 1877

Thos Murrell $\frac{3}{4}$ C
Variation $7\frac{1}{2}$ ° E James Vincent $\frac{3}{4}$ M

I H. Hulen C. S. of C. Tex. do hereby certify that the foregoing Plat and field notes were made according to law and that the limits boundaries and courses together with marks natural and artificial are therein truly described H. Hulen C. S. & C. Tex.

Survey No 1 Section No 3.

The State of Texas $\frac{3}{4}$ Plat and field notes County of Coake $\frac{3}{4}$ of a survey of 160 acres

of land made by virtue of an act entitled an act for the subdivision and sale of the University Land Passed 1874 and an act Passed 1876. Said survey is NE quarter of Section No 3. Situated in Cooke County Texas on the waters of Red River about 10 miles NE of Gainsville. Beginning at the NW cor sur No 2 Sec No 2 pile stone in prairie. Thence West 826 ras the SE cor L. K. Ham sur 1040 ras the NE cor of of sur No 2 Sec No 3 pile stone Thence South 870 ras its SE cor Thence East 200 ras an old cor 268 ras Spring branch 958 ras branch 1040 ras the SW cor Sur No 2 Sec No 2 pile stone in prairie a P O mk x x brs S 46 N 13 ras a g mk x x brs S 30 E 9 ras. Thence North 870 ras with N B line of said sur to place of beginning. Surveyed Dec. 15. 1877

Variation 7° 30' E

Thos Merrill $\frac{2}{3}$ C

Joseph Weaver $\frac{2}{3}$ M.

I H. Hulen C. S. C. T. Texas do hereby certify that the foregoing Plat and field notes were made according to law and that the limits boundaries and corners together with marks natural and artificial are therein truly described.

H. Hulen C. S. C. T. Tex

Survey No 3 Section No 3.

The State of Texas $\frac{2}{3}$ Plat and field notes of a survey County of Cooke $\frac{2}{3}$ of 169 ams of land made by virtue of an act entitled an act for the subdivision and sale of the University Land Passed 1874 and an act Passed 1876. Said survey is SW quarter of Section No 4. Situated in Cooke County Texas on the waters of Red River about 10 miles NE of Gainsville. Beginning at the SE cor sur No 2 Sec No 3 at the centre of said sec. Thence West with S B line of same 1098 ras pile stone on Bank Red River. Thence South on Bank of said

River 870 ras the S E cor of Sec No 3 pile
stone Thence East 1098 ras pile stone. Thence
North with N B line of sur No 4 Sec No 3
870 ras to place of beginning. Surveyed
December 15th 1877
Variation 7 $\frac{1}{2}$ E

Thos Murrell 3 C

Janus Henderson 3 M

I H Kullen C. S. C. C. Tex do
herby certify that the foregoing Plot and
field notes were made according to law and
that the limits boundaries and corners together
with marks natural and artificial are therein
truly described. H Kullen C. S. C. C. Tex

Survey No 4 Section No 3.

The State of Texas } Plot and field notes of
County of Cooke } a survey of 160 acres of land
made by virtue of an act entitled an act for
the subdivision and sale of the University Land.
Passed 1874 and an act Passed 1876. Said survey
is S E quarter of section No 3 situated in
Cooke County Texas on the waters of Red River
about 10 miles N E of Gainesville. Beginning at
the S E cor of sur No 1 Sec 3 a pile stone for a
P. O. mk x x brs 846 N 13 ras do mk x x brs 830 E
9 ras. Thence West 55 ras a branch 120 ras small
prairie 810 ras Spring branch course S N 878 ras
old cor 1040 ras pile stone the S E cor Sur No 2
Sec 3 the centre of said Sec Thence South with
E B line of No 3 Sec 3 870 ras to S E cor Thence
East 1040 ras pile stone in ravine an Elm
mk x x brs 863 E 18 ras do mk x x brs 844 E
14 ras Thence North 870 ras to place of begin-
ning. Surveyed Dec 15 1877.

Thos Murrell 3 C

Variation 7 $\frac{1}{2}$ E - Janus Henderson 3 M

Lines mk'd =

I H Hulen C.S. of Co. Texas do hereby certify that the foregoing Plot and field notes were made according to law and that the limits boundaries and corners together with marks natural and artificial are therein truly described. H Hulen C.S. Co. Tex.

Survey N^o 1 Section 4.

The State of Texas } Plot and field notes of a survey of
County of Cooke } 160 acres of land made by virtue of
an act entitled an act for the subdivision and sale of
the University Land" Passed 1874 and an act Passed
1876. Said survey is NE quarter of section N^o 4
situated in Cooke County Texas on the waters of
Red River about 10 miles NE of Gainesville.

Beginning at the SE cor of Section N^o 3 pile stone
in ravine for an Elm mk x x br S 63° E 18 ras a double
Elm mk x x S 44° E 17 ras Thence West with S B line
of Sur N^o 4 Sec N^o 3 1040 ras its SW cor pile stone
Thence South 870 ras the centre of section 4 pile stone
one mk x ~~stone~~ ~~stone~~ on west side of hill for a P.O.
mk x x br East 37 ras. Thence East 518 ras ravine
1040 ras pile stone a burnt snag br West 17 ras
Thence North 870 ras to place of beginning.

Surveyed Dec 15th 1877.

Thos Murrell C.S.

Variation 7 1/2 East -

A W Williams C.S.

Lines mk^d = -

I H Hulen C.S. of Co.

Texas do hereby certify that the foregoing Plot
and field notes were made according to law and
that the limits boundaries and corners together
with marks natural and artificial are therein
truly described. H Hulen C.S. Co. Tex.

Survey N^o 2 Section 4.

The State of Texas } Plot and field notes of a
County of Cooke } survey of 169 acres of land
made by virtue of an act entitled an act
for the subdivision and sale of the University

Land" Passed 1874 and an act Passed 1876
Said survey is NW quarter of Section No 4,
Situating in Cooke County Texas on the waters
of Red River about 10 miles NE of Gainesville
Beginning at the centre of Section No 4 at SW
corner of sur No 1 Sec 4 pile stone on West
side of hill a P O mark x x brs East 37 ras Thence
North with N Blinc of Sur No 1 870 ras
its NW cor on S Blinc Sec No 3 Thence West
with S Blinc of Sur No 3 Sec 3 1098 ras
its SW corner on bank of Red River Thence
South 870 ras pile stone the NW cor. of
sur No 3 Sec 4 Thence East 1098 ras to
the place of beginning, Surveyed Dec 15th 1877.

Variation $7\frac{1}{2}$ E Thos Murrell S B
Linc mark = J D Williams S W.

J H Kullen C S of C C Texas do
hereby certify that the foregoing Plot and
field notes were made according to law
and that the limits boundaries and corners
together with marks natural and artificial
are therein truly described

J H Kullen C S of C C Tex
Survey No 3 Section No 4.
The State of Texas S Plot and field notes of
County of Cooke S a survey of 169 acres of
land made by virtue of an Act entitled an
act for the subdivision and sale of the
University Land" Passed 1874 and an Act
Passed 1876 said survey is SW quarter of
Section No 4 Situating in Cooke County
Texas on the waters of Red River about
10 miles NE of Gainesville, Beginning at
the NW cor of sur No 4 Sec 4 centre of
Section 4 pile stone on West side of hill

a P.O. mk + brs East 3700r Thence South 2020r
 a P.O. mk ~~is~~ on N & S sides 2700r as Spring branch course
 West 4960r as a P.O. mk ~~is~~ on N & S sides on North bank
 of ravine 750 dup ravine 870 r as pile stone a
 double P.O. brs South 4 r as a small P.O. mk + brs
 East 4000r. Thence West 1098 r as pile stone on N
 line of of N & S No 8. Thence North with said line 870
 r as the S N cor of sur No 2 Sec 4 Thence East 1098 r as
 with S B line of same to beginning. Surveyed Dec
 19th 1877

Thos Humell S. C.

Variation $7\frac{1}{2}^{\circ}$ East — A. D. Williams S. W.

I H. Kulin C. S. of C. S. Texas do hereby
 certify that the foregoing Plat and field notes
 were made according to law and that the limits
 boundaries and course together with marks natural
 and artificial therein truly described

H. Kulin C. S. C. S. Texas.

Survey No 4 Section 4.

The State of Texas S. C. Plat and field notes of a survey
 County of Coake $\frac{3}{4}$ of 160 acres of land made by virtue
 of an act entitled an act for the subdivision and sale
 of the University Land". Passed 1874 and an act
 Passed 1876 Said survey is S E quarter of section
 No 4. Situated in Coake County Texas on the
 waters of Red River about 10 miles NE of Gaines
 ville. Beginning at the centre of Sec No 4
 pile stone on West side hill for a P.O. mk + brs
 East 3700r Thence South with E B line of sur
 No 3 Sec No 4 870 r as its S E cor a pile stone
 for a double P.O. mk + brs West 4 r as a small P.O.
 mk brs East 3 r as ^{Thence} East 1370 P.O. mk on E & N
 sides = 535 r as P.O. 12 in in dia mk ~~is~~ on E & N sides
 640 r as Chalycate Spring 775 r as do 880 r as do
 910 r as do 920 r as do 970 r as do 1000 r as do 1040
 r as large pile stone for a P.O. mk + brs East

7 was a P.O. mk + br N46°E 3 ras Thence North
870 ras SE cor Sur N°1 Sec 4 pile stone in field
about snag br West 17 ras Thence West 1040 ras
to beginning. Survey Dec 19th 1877.

Thos Murrell $\frac{3}{4}$ b

Variation $\frac{1}{2}$ East. A N Williams $\frac{3}{4}$ W.

I H Hulen C.S. of C.C. Tex do,
herby certify that the foregoing Plat and
field notes were made according to law
and that the limits boundaries and corners
together with marks natural and artificial
are therein truly described

H Hulen C.S. C.C. Tex

Survey N°1 Section N°5.

The State of Texas $\frac{3}{4}$ Plat and field notes of a
County of Cooke $\frac{3}{4}$ survey of 160 acres of land
made by virtue of an act entitled an Act
for the subdivision and sale of the Univer-
sity Land. Passed 1874 and an Act Passed
1876. Said survey is NE quarter of Section N°5
Situated in Cooke County Texas on the
waters of Red River about 10 miles NE
of Gainsville. Beginning at the NE corner
of said Section N°5 on E Bline of said league
N°8 pile stone for a P.O. mk + br N30E
7 ras do, mk + br S33°N 10 ras Thence West
1040 ras pile stone ~~xxxxxx~~ a P.O. mk + br N20E 2 ras
do mk + br S71°E 4 ras.
~~xxxx~~ S63E 15 ras ~~xxxx~~ ~~xxxx~~ ~~xxxx~~ ~~xxxx~~
~~xxxx~~ the SE cor of sur N°3 Sec N°2 Thence
South with E Bline of sur N°2 Sec 5 870
ras its SE cor centre of section N°5 pile
stone a P.O. mk + br N45°W 10 ras do, mk
+ br N40E 14 ras. Thence East 1040 ras the
E Bline League 8 stake in field a P.O. mk
+ br S80°E 9 ras Thence North ~~xx~~ with

said line 870 ras to place of beginning. Surveyed Dec 19th 1877. S W Dutton $\frac{3}{4}$ C

Variation 7 $\frac{1}{2}$ East. A N Williams $\frac{3}{4}$ M.

I H Hulen C.S. of C.C. Texas do hereby certify that the foregoing Plot and field notes were made according to law and that the limits boundaries and corners together with marks natural and artificial are therein truly described.

H Hulen C.S. C.C. Tex.

Survey No 2 Section No 5.

The State of Texas $\frac{3}{4}$ Plot and field notes of a County of Cooke $\frac{3}{4}$ survey of 160 acres of land made by virtue of an act entitled an act for the subdivision and sale of the University Land Passed 1874 and an act Passed 1876. Said survey is NW quarter of Section No 5. Situated in Cooke County Texas on the waters of Red River about 10 miles NE of Gainesville. Beginning at the NW cor of sur No 1 Sec No 5 pile stone for a $\frac{1}{2}$ mk x x br 72 $\frac{1}{2}$ E 2 ras do mk x x br 871 E 4 ras. Thence West with SB line of sur No 3 Sec No 2 1040 ras the SW cor of Sec 2 pile stone in ravine an Elm mk x x br 863 E 18 ras a double Elm mk x x br 844 E 17 ras Thence South with E B line of Sur No 1 Sec No 4 870 ras its SE cor pile stone in field for a burnt snag br West 17 ras Thence East with N B line of Sur No 3 Sec 5 1040 ras its NE cor and centre cor of Sec 5. Thence North with N B line of Sur No 1 Section 5 870 ras to place of beginning. Surveyed Dec 20th 1877

Variation 7 $\frac{1}{2}$ East. A N Williams $\frac{3}{4}$ C

S W Dutton $\frac{3}{4}$ M.

I H Hulen C.S. of C.C. Texas do hereby certify that the foregoing Plot and field notes were made according to law and that the limits boundaries and corners together with marks natural and artificial

are therein truly described. H. Kulin C.S. of Texas
 Survey No 3 Section 5.

The State of Texas Plot and field notes of a
 County of Coake of a survey of 160 acres of land
 made by virtue of an act entitled an act for the
 subdivision and sale of the University Land
 Passed 1844 and an act Passed 1846. Said survey
 is S.W. quarter of Section No 5. Situated in
 Coake County Texas on the waters of Red River
 about 10 miles N.E. of Gainerville. Beginning
 at N.W. cor of sur No 4 Sec 5 center of Sec 5
 pile stone a P.O. mk + brs N45° N 10 rrs do mk +
 N40° E 14 ras Thence West with S Blinn of of
 Sur No 2 Sec 5 10 rrs as its S.W. cor pile stone
 from which a burnt snag brs West 17 ras. Thence
 South with E Blinn of of sur No 4 Sec 4 870
 ras its S.E. cor pile stone for a P.O. mk + brs
 East 7 rrs a B.J. mk + brs N46° E 3 ras. Thence
 East 1040 ras pile stone in field a P.O. mk
 S brs East 75 ras the S.W. cor of sur No 4 Sec 5
 Thence North with W Blinn of said Sur No 4
 870 ras place of beginning Surveyed
 Dec 20th 1847.

Variation 7/2 E.

S.W. Patton C
 A.P. Williams M.

I H. Kulin C.S. of Texas do
 hereby certify that the foregoing Plot and field
 notes were made according to law and that
 the limits boundaries and corners together with
 marks natural and artificial are therein
 truly described. H. Kulin C.S. of Texas

Survey No 4 Section No 5.

The State of Texas Plot and field notes
 County of Coake of a survey of 160 acres of
 land made by virtue of an act entitled
 an act for the subdivision and sale of the

University Land." Passed 1874 and an Act Passed 1876
 Said survey is S E quarter of Section No 5. Situated
 in Cooke County Texas on the waters of Red River
 about 10 miles NE of Gainesville. Beginning at the
 S E cor of sur No 1 Sec 5 pile stone for a P.O. mark xx
 brs N 80° E 9 ras, ~~xxxxxx~~ ~~xxxxxx~~ ~~xxxxxx~~ ~~xxxxxx~~. Thence West
 1040 ras the S W cor of sur No 1 and centre of said
 Section No 5 pile stone a P.O. mark xx brs N 40° E 14
 ras do brs S 45° E 10 ras. Thence South with E Blinn
 of sur No 3 Sec 5 870 ras its S E cor ^{piled stone in field} ~~xxxxxx~~ P.O. mark
 S brs East 75 ras Thence East 320 ras branch course
 S E 760 ras P.O. mark = on E & W sides 1040 ras E Blinn
 of League 8 stake in field for cor. Thence North 870
 ras to place of Surveyed Dec 20th 1877.

Variation 7 1/2 East

S W Nutton ³/₃ b

A O Williams ³/₃ M.

I H Hulen C. S. C. Texas do hereby
 certify that the foregoing Plot and field notes
 were made according ^{to Law} and that the limits boundaries
 and corners together with marks natural and
 artificial are therein truly described.

H Hulen C. S. C. Tex

Survey No 1 Section 6.

The State of Texas ³/₃ Plot and field notes of a survey
 County of Cooke ³/₃ of 160 acres of land made by virtue
 of an Act entitled an Act for the subdivision and
 sale of the University Land" Passed 1874 and an
 Act Passed 1876. Said survey is NE quarter of
 Section No 6. Situated in Cooke County Texas
 on the waters of Red River about 10 miles NE
 of Gainesville. Beginning at the S E corner of Sur
 No 4 Sec No 5 pile stone in field Thence ^{with} with
 E Blinn of same 1040 ras its S W cor. pile stone in
 field a P.O. mark S brs East 75 ras Thence South
 870 ras with E Blinn Sur No 2 Sec 6 its S E cor

stake in small prairie for a P.O. mk x x brs
 S 24° N 7 ras dg mk x x brs S 12 1/2° N 18 ras Thence
 East with N Bline of sur No 4 Sec 6 1040 ras
 its NE corner pile stone in field E Bline
 of League 8. Thence North 145 ras Crooke P.O.
 mk = on N & S sides 450 ras branch 505 ras small
 P.O. mk = on N sides 870 ras to beginning.

Surveyed Dec 20 1877. James Webster 3/6
 Variation 7 1/2 East. Henry Hollis 3/6

I H. Kulen C.S. of C.C. Texas do
 hereby certify that the foregoing Plot and field
 notes were made according to law and that
 the limits boundaries and corners together with
 marks natural and artificial are therein
 truly described. H. Kulen C.S. C.C. Tex

Survey No 2 Section 6.

The State of Texas 3/6 Plot and field notes of
 County of Cooke 3/6 a survey of 160 acres of
 land made by virtue of an Act entitled
 an act for the subdivision and sale of the
 "University Land" Passed 1844 and an act
 Passed 1846. Said survey is NW quarter of
 section No 6. Situated in Cooke County Texas
 on the waters of Red River about 10 miles
 NE of Gainesville. Beginning at the NW
 cor of sur No 1 section 6 pile stone in field
 for a P.O. mk 5 brs East 75 ras Thence West
 1040 ras the SW cor of sur No 3 Sec 5 pile
 stone a P.O. mk x x brs East 7 ras a B.J. mk x
 brs N 46° E 3 ras. Thence South with E B
 line of sur No 1 Sec 7 870 ras its SE cor
 pile stone for a P.O. mk x x brs S 32° E 2 ras
 dg mk x x brs S 57° E 2 ras. Thence East 28 ras a
 stake for cor in small prairie the SW cor

of Sur No 1 Sec 6 Centre cor of Section 6 Thence North
 with N B line of Sur No 1 870 ars to the beginning
 Surveyed Dec 20th 1877. John Webster S B
 Variation 7 1/2 East Henry Keallis S W

J H Hulen Esq of Co Texas do hereby
 certify that the foregoing Plot and field notes were made
 according to law and that the limits boundaries and
 corners together with marks natural and artificial
 are therein truly described. H Hulen Esq of Co Texas

Survey No 3 Section No 6.

The State of Texas S Plot and field notes of a survey
 County of Cooke S of 160 acs of land made by
 virtue of an act entitled "an act for the subdivision
 and sale of the University Land" Passed 1874 and
 an act Passed 1876. Said Survey is SW quarter of
 Section No 6 Situated in Cooke County Texas
 on the waters of Red River about 10 miles
 NE of Gainsville Beginning at the SW cor of
 Sur No 1 Sec 6 Centre cor of said Sec 6 stake in
 small in small prairie a PO mk x x brs S 24 W
 17 ras dg mk x x brs S 12 1/2 W 18 ras Thence West on SB
 line of Sur No 2 Sec 6 ¹⁰⁴⁰ pile stone for a PO mk
 x x brs S 32 E 2 ras dg mk x x brs S 57 E 2 ras. Thence
 South with E B line of Sur No 4 Sec 7 870 ras its
 SE cor pile stone an old bearing tree mk x on
 South side brs S 44 W 6 ras dg mk x x brs S 32 E 8 ras
 Thence East with S B line of League 81040 ras
 the SW cor of Sur No 4 Sec 6 pile stone a small
 B J mk x brs S 18 1/2 E 2 ras a PO mk x x brs N 82 E
 32 ras Thence North with N B line of sur No.
 4 Sec 6 - 870 ras to beginning John Webster S B
 Surveyed Dec 21st 1877 Henry Keallis S W.

J H Hulen Esq of Co Texas do hereby
 certify that the foregoing Plot and field notes
 were made according to law and that the limits

boundaries and corners together with marks natural and artificial are therein truly described. H. Hulen C.S.C. Tex

Survey N^o 4 Section N^o 6.

The State of Texas $\frac{3}{4}$ Plot and field notes County of Cooke $\frac{3}{4}$ of a survey of 160 acres of land made by virtue of an act entitled an act for the subdivision and sale of the University Land Passed 1874 and an act Passed 1876. Said survey is SE quarter of section N^o 6. Situated in Cooke County Texas on the waters of Red River about 10 miles NE of Gainesville. Beginning at the SE cor of Sur N^o 1 Sec 6 pile stone in field Thence West 894 var a P O 8 in in dia mk^a on E & W sides 1040 var pile stone for a P O mk $\times \times$ br S 24^o W 14 var do mk $\times \times$ br S 12^o W 18 var Thence South 870 var the SE cor of sur N^o 3 sec 6 pile stone a P O mk ~~with old cross~~ on South side ~~br~~ S 82^o E 32 var ~~mk~~ a B.J. mk \times br S 18^o E 2 var Thence East 510 var Spring branch course SE 1040 var stake the E B line of League N^o 8 a P O 24 in in dia br West 3 var Thence North 870 var to place of beginning James Webster $\frac{3}{4}$ C Survey Dec 20 1877 Henry Hollis $\frac{3}{4}$ M. Variation 7^o E

I H. Hulen C.S.C. of C.S. Texas do hereby certify that the foregoing Plot and field notes were made according to law and that the limits boundaries and corners together with marks natural and artificial are therein truly described

H. Hulen C.S.C. Tex

Survey No 1 Section 7.

The State of Texas $\frac{3}{4}$ Plot and field notes of a survey
 County of Cooke $\frac{3}{4}$ of 160 acres of land made by virtue
 of an act entitled an act for the subdivision and sale
 of the University Land" Passed 1874 and an act Passed
 1876. Said Survey is NE quarter of section No 7.
 Situated in Cooke County Texas on the waters of
 Red River about 10 miles NE of Gainesville.
 Beginning at the NW corner No 2 Sec 6 pile stone
 for a P.O. mk x x br East 7 ras a B J mk x br N 46° E 3 ras
 Thence West with S Blinn of Sur No 4 Sec 4 1040 ras
 its SW cor a pile stone for a double P.O. mk x br
 South 4 ras a small P.O. mk x br East 3 ras Thence
 South 870 ras the centre of Sec 7 pile stone for
 a P.O. mk x x br N 44° W 13 ras a S O mk x x br N 65° E 9
 ras Thence East 1040 ras the SW cor of Sur No 2
 Sec 6 pile stone for a P.O. mk x x br S 32° E 2 ras dg
 mk x x br S 54° E 2 ras. Thence North with N Blinn
 of Sur No 2 Sec 6 870 ras place of beginning.

Surveyed Dec 21st 1877.

Variation $7\frac{1}{2}$ ° E

James Webster $\frac{3}{4}$ C
 Henry Hollis $\frac{3}{4}$ W

J H Hullen C S of C. Texas do hereby
 certify that the foregoing Plot and field notes were
 made according to law and that the limits bound-
 aries and corners together with marks natural
 and artificial are therein truly described.

J H Hullen C S of C. Texas

Survey No 2 Section 7
 The State of Texas $\frac{3}{4}$ Plot and field notes of a survey
 County of Cooke $\frac{3}{4}$ of 169 acres of land made by
 virtue of an act entitled an act for the subdivision
 and sale of the University Land" Passed 1874
 and an act Passed 1876. Said survey is NW quarter
 of Section No 7. Situated in Cooke County Texas
 on the waters of Red River about 10 miles
 NE of Gainesville. Beginning at the NW

cor of sur N^o 1 Sec 7 pile stone a P O mk x x br
 South 4 ras dq mk x br East 3 ras
 Thence West 1098 ras the W B line of W L
 N^o 8 and the S W cor of sur N^o 3 Sec N^o 4
 pile stone. Thence South 870 ras pile stone
 near branch N W cor of sur N^o 3 Sec 7
~~from~~ P O ~~xxx~~ ~~xxx~~ ~~xxx~~ ~~xxx~~ mk x x on West
 side Thence East 302 ras centre of Creek
 course South 1098 ras pile stone from a P. O. mk x x
 br N 44^o W 13 ras a S O mk x x br N 65^o E 9 ras
 Thence North with W B line of sur N^o 1 Sec
 7-870 ras place of beginning

Surveyed Dec 20 1877. J. James Webster J. C.
 Variation 7^o E. J. Henry Hollis J. M.

J. H. Hulen C. S. of C. C. Texas do
 hereby certify that the foregoing Plot and
 field notes were made according to law
 and that the limits boundaries and corners
 together with marks natural and artifi-
 cial are therein truly described.

J. H. Hulen C. S. C. C. Tex
 Survey N^o 3 Section 7.

The State of Texas J. Plot and field notes
 County of Cooke J. of a survey of 169 acres
 of Land made by virtue of an act entitled
 an act for the subdivision and sale of the
 University Land" Passed 1874 and an act
 Passed 1876. Said Survey is S W quarter of
 Section N^o 7. Situated in Cooke County
 Texas on the waters of Red River about
 10 miles NE of Gainesville. Beginning at
 the centre of Sec 7 pile stone the S E cor
 of sur N^o 2 Sec 7 a P O mk x x br N 44^o W 13
 ras a S O mk x x br N 65^o E 9 ras Thence
 West 1098 ras a P O mk with x x on West

side Thence South 410 ras branches 365 ras P.O. mk =
 870 ras pile stone the SW cor of League 8 (old
 corner not found) a P.O. mk SW br N55 W 9 ras dg
 mk x br S34 E 14 ras Thence East 220 ras creek
 257 ras leave same 280 ras same creek 380 ras leave
 same 660 ras rocky ravine 810 ras 80 mk = 1098
 ras pile stone a P.O. mk x br N77 E 8 1/2 ras
 the SW cor sur N^o 4 Sec 7 Thence North 870 ras place
 of beginning. Surveyed Dec 20th 1877

James Webster $\frac{3}{4}$

Variation 7 1/2 East - Henry Hallis $\frac{3}{4}$

J. H. Kullen C.S. & C. Texas do hereby
 certify that the foregoing Plot and field notes were
 made according to law and that the limits bound-
 aries and corners together with marks nat-
 ural and artificial are therein truly described
 J. H. Kullen C.S. & C. Texas.

Survey 4 in Section 7.

The State of Texas $\frac{3}{4}$ Plot and field notes of a
 County of Cooke $\frac{3}{4}$ survey of 160 acres of land
 made by virtue of an act entitled an act for
 the subdivision and sale of the University Land
 Passed 1874 and an act Passed 1876. Said survey
 is SE quarter of Section N^o 7. Situated in
 Cooke County Texas, on the waters of Red
 River about 10 miles NE of Gainsville
 Beginning at the SW cor of sur N^o 2 Sec 6 pile
 stone P.O. mk x br S32 E 2 ras dg mk x br
 S57 E 2 ras Thence West 1040 ras the SW cor
 of said sur N^o 1 and NW corner for N^o 3 Sec 7.
 Thence South 870 ras the SE cor of said sur
 N^o 3 pile stone for a P.O. mk x br N77 E
 8 1/2 ras. Thence East 520 ras pile stone a
 P.O. mk x br N65 W 4 ras 1040 ras pile stone
 for a P.O. mk with old x on South side br

844 M 6 ras do MK x x brs 832 E 8 ras
 Thence North 870 ras the place of beginning
 Surveyed Dec 20th 1877 James Webster J B
 Variation 7¹/₂ E. Henry Hollis J M
 J H Kulin C S of Co Texas

do hereby certify that the foregoing Plot and
 field notes were made according to law
 and that the limits boundaries and corners
 together with marks natural and arti-
 ficial are therein truly described

J H Kulin C S Co Tex

E 8 was
of beginning
Webster 3 B
Hollis 3 M
of 66 Texas
ing Plot and
ing to law
s and comm
and anti
ribed
66 Tex



